

# 1:250 000 SCALE COLOUR RASTER

(s)<u></u>

Dual carriageway

Dual carriageway

Dual carriageway

**=**A499

■(A861)=

## **Customer information**

© Crown copyright and/or database right 2023 OS

Additional data sourced from third parties, including public sector information licensed

While we have endeavoured to ensure that the information in this product is accurate, we cannot guarantee that it is free from errors and omissions, in particular in relation to information sourced from third parties.

Ordnance Survey, OS and OS logos are registered trade marks of Ordnance Survey Limited, Britain's mapping agency.

### **General information**

#### LAND FEATURES



Buildings

Ĭ Mast

Wood

. 6 Public telephone

Landmark

### St Cuthbert's Way

6 **(** 

Airport (scheduled flights) with / without customs

Airport (non-scheduled flights) with customs facilities

 $\oplus$ 

Heliport

Ϋ́

Windmill

Wind turbine

 $\boxtimes$ 

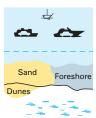
Solar farm (selected)

ł

Ť.

Lighthouse, in use / disused

#### WATER FEATURES



Light-vessel Ship, Catamaran

Ferry route (vehicles)

High Water Mark

Marsh

Lake and river

Canal

### **ANTIQUITIES**

Native fortress Site of battle (with date) FORT Roman antiquity Roman road (course of) Castle -Other antiquities

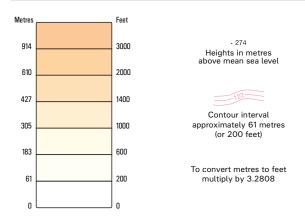
#### BOUNDARIES

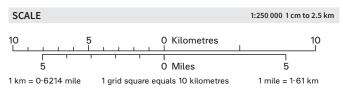


National

National Park

RELIEF Heights in metres





### **Communications**

#### PRIMARY ROUTES

These form a network of recommended through routes which complement the motorway system. Selected places of major traffic importance are known as Primary Route Destinations and are shown on this map thus **OXFORD** 

Not necessarily rights of way

Motorway with junction and junction number, service areas (full and limited access)

Motorway junction with limited interchange

Motorway under construction

Primary route with service area full and limited opening

Primary route with roundabout or multiple level junction, full and limited interchange

Primary route under construction

Main road with toll and road tunnel

Main road with roundabout or multiple level junction

Main road under construction

Secondary road with gradient steeper than 1 in 7 or 14%

Narrow road with passing places

Road generally more than 4m wide

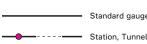
Road generally less than 4m wide

Road with restricted access



Distances in miles between markers

### **RAILWAYS**



Standard gauge track

Narrow gauge track



Road crossing under Level crossings

Light Rail System with station

### Tourist information

†	Abbey, Cathedral, Priory	₽	Museum
•	Aquarium	•	Nature or forest trail
X	Camp site	1	Nature reserve
<b></b>	Caravan site	$\Rightarrow$	Other tourist feature
<b>AX</b>	Camping and caravan site	P&R	Park and Ride
<u> </u>	Castle	<del>/\</del>	Picnic site
M	Cave	<b>60</b>	Preserved railway
W	Country park	*	Racecourse
×	Craft centre	3	Skiing
**	Garden	<u>**</u>	Theme Park
	Golf course or links	316	Viewpoint
A	Historic house	<b>\</b>	Wildlife park
ii	Information centre, all year / seasonal		Youth hostel
ю́н	Motor racing		Zoo