

# 

# 1: 25 000 scale



# **Customer Information**

© Crown copyright 2022. All rights reserved. Version 2022-09

While we have endeavoured to ensure that the information in this product is accurate, we cannot guarantee that it is free from errors and omissions, in particular in relation to information sourced from third parties. Ordnance Survey, OS, and OS logos are registered trade marks of Ordnance Survey Limited, Britain's mapping agency.

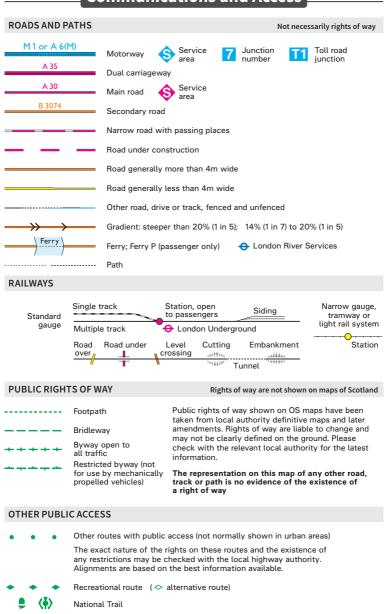
Reproduction in whole or in part by any means is prohibited without the prior written permission of Ordnance Survey Limited.

Additional data sourced from third parties, including public sector information licensed under the Open Government Licence.

# **Technical Information**

Base map constructed on Transverse Mercator Projection, Airy Ellipsoid, OSGB (1936) datum. Vertical datum mean sea level. The latitude, longitude graticule overlay is on the ETRS89 datum and is compatible with the WGS84 datum used by satellite navigation devices.

# **Communications and Access**



Traffic-free cycle route

National cycle network route number - traffic free; on road

Permissive footpath Permissive bridleway Permissive bridleway of way. The agreement may be withdrawn.



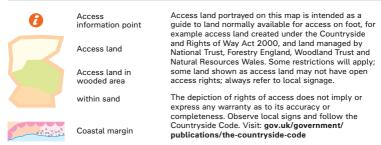
Firing and test ranges in the area. Danger! Observe warning notices



Access permitted within managed controls, for example, local byelaws.

For more information: gov.uk/guidance/public-access-to-military-areas

## ACCESS LAND (England and Wales)



All land within the 'coastal margin' (where it already exists) is associated with the England Coast Path (nationaltrail.co.uk/england-coast-path) and is by default access land, but in some areas it contains land not subject to access rights - for example cropped land, buildings and their curtilage, gardens and land subject to local restrictions including many areas of saltmarsh and flat that are not suitable for public access. The coastal margin is often steep, unstable and not readily accessible. Please take careful note of conditions and local signage on the ground.

## PUBLIC ACCESS (Scotland)



National Trust for Scotland, always open

National Trust for Scotland, limited access - observe local signs

Woodland Trust Land

Forestry and Land Scotland, normally open - observe local signs \* New symbol from 2021 onwards

In Scotland, everyone has access rights in law (Land Reform Scotland Act 2003) over most land and inland water, provided access is exercised responsibly. This includes walking, cycling, horse-riding and water access, for recreational and educational purposes, and for crossing land or water. Access rights do not apply to motorised activities, hunting, shooting or fishing, nor if your dog is not under proper control.

The Scottish Outdoor Access Code is the reference point for responsible behaviour, and can be obtained at outdooraccess-scotland.com or by phoning your local Scottish Natural Heritage office.

# **General Information**

### **GENERAL FEATURES**

Curr

	Gravel pit	Δ	Triangulation pillar
Come De la	Sand pit	T	Mast
Second -		X	Windmill with or without sails
	Other pit or quarry	Ĭ	Wind pump
	Landfill site or slag/spoil heap	个	Wind turbine
			Building; important building
pylon pole	Electricity transmission line		Sananig, important Sananig
	Electricity durishission are	$\boxtimes$	Glasshouse
	Solar farm		Youth hostel
			Bunkhouse, camping barn or other hostel
MANANANANAN	Slopes		Bus or coach station
+	Place of worship	ÂÂ	Lighthouse; disused lighthouse
Current or former place of worship;		$\checkmark$	Beacon
with tower			

- - with spire, minaret or dome

# ABBREVIATIONS

	See	web	site	for	full	list
--	-----	-----	------	-----	------	------

BP	Boundary post	MP; MS	Milepost; Milestone
BS	Boundary stone	Mon	Monument
CG	Cattle grid	PO	Post office
CH	Clubhouse	Pol Sta	Police station
F Sta	Fire Station	Resr	Reservoir
FB	Footbridge	Sch	School
Ind Est	Industrial Estate	TH	Town hall
Liby	Library	NTL	Normal tidal limit
Mkt	Market	Wks	Works
Meml	Memorial	•W: Spr	Well: spring

## BOUNDARIES

_ + _ +	National		Civil Parish (CP); England or Community (C); Wales	
_ · _ · _ ·	County; England		National Park boundary	
	- Unitary Authority (UA), London Borough (LB), Metropolitan District (Met Dist) or District (Scotland & Wales are solely Unitary Authorities)			

## ARCHAEOLOGICAL AND HISTORICAL INFORMATION

ૡ૾ૺ૰	Site of antiquity	VILLA	Roman	* !!!!!!!!!	Visible earthwork
» 1066	Site of battle (with date)	Castle	Non-Roman		

Information sourced from Historic England, Historic Environment Scotland and the Royal Commission on the Ancient and Historical Monuments of Wales.

## HEIGHTS AND NATURAL FEATURES

	Water	The contour interval on 1:25 000 maps are shown at 5m and/or 10m vertical interval, to provide the most detailed heighting available.			
	Mud	Contours Vertical face/cliff Outcrop			
	Sand	95 200 at 11 1979 10 25 25 25 25 25 25 25 25 25 25 25 25 25			
	Shingle	5m 10m Scree rock Boulders			
Survey height;         Surface heights are to the nearest metre above mean sea le           52 ·         Ground           284 ·         Air   Survey heights are shown, the first is the height of the sector brackets) to a separate point which is the highest natural su					

VEGETATION		Limits of vegetation are defined by positioning of symbols		
** **	Coniferous trees	00- 00- 00-	Scrub	
40 40	Non-coniferous trees	ഹിം ന പം. തിയ	Bracken, heath or rough grassland	
Her Her Her Her	Coppice	and them and the solution	Marsh, reeds or saltings	
	Orchard			

# Tourist & Leisure Information

亩	Art gallery (notable / important)	ÎM	Museum
۹	Boat hire	×	National Trust
	Boat trips	1	Nature reserve
A	Building of historic interest	$\overrightarrow{x}$	Other tourist feature
÷	Cadw	Ρ	Parking
Ă	Camp site	P&R	Park and ride, all year
, <b>ÇX</b>	Camping and caravan site	P&R	Park and ride, seasonal
<b>,</b>	Caravan site	c	Phone; public, emergency
	Castle or fort	X	Picnic site
+	Cathedral or abbey		Preserved railway
ĬĬĬ	Country park	<b>_</b>	Public house(s)
ъ	Craft centre	<b>;</b> ];	Public toilets
6746	Cycle hire	٢	Recreation, leisure or sports centre
ৰ্ক্ষ	Cycle trail	1	Slipway
	English Heritage	<u>*</u>	Theme or pleasure park
ð	Fishing	S/2	Viewpoint
**	Garden or arboretum	V	Visitor centre
	Golf course or links	•	Walks or trails
<u>₩</u>	Heritage centre	<u>S</u>	Water activities (board)
	Historic Scotland	ž	Water activities (paddle)
U	Horse riding	3	Water activities (powered)
i	Information centre		Water activities (sailing)
i	Information centre, seasonal		Watersports centre (multi-activity)
	Mountain bike trail	$\bigcirc$	World Heritage site / area

## UNIQUE SYMBOLS

#### NATIONAL PARK INFORMATION CENTRES





Pembrokeshire Coast

80

Yorkshire Dales

### HADRIAN'S WALL



Roman site

#### NORFOLK BROADS



Windmill (open to the public)



Electric boat charging point



Moorings (free)

## ISLES OF SCILLY WILDLIFE TRUST



Closed

Always open

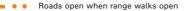
Limited opening

MINISTRY OF DEFENCE (MOD) AREA - Purbeck & South Dorset



Range walk starting point

Range walks



Restricted access to the public within Firing Ranges. Contact MOD for Range Live Firing and Access information: gov.uk/guidance/public-access-to-military-areas