

LEGEND

1: 50 000 scale



Customer Information

© Crown copyright 2022 All rights reserved. Version 2022-01

While we have endeavoured to ensure that the information in this product is accurate, we cannot guarantee that it is free from errors and omissions, in particular in relation to information sourced from third parties.

Ordnance Survey, OS and OS logos and are registered trade marks of Ordnance Survey Limited, Britain's mapping agency.

Reproduction in whole or in part by any means is prohibited without the prior written permission of Ordnance Survey Limited.

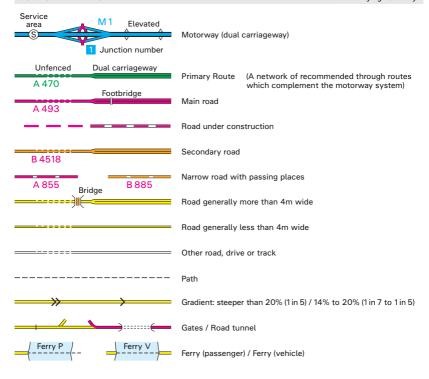
Additional data sourced from third parties, including public sector information licensed under the Open Government Licence.

Technical Information

Base map constructed on Transverse Mercator Projection, Airy Ellipsoid, OSGB (1936) datum. Vertical datum mean sea level (Newlyn). The latitude, longitude graticule overlay is on the ETRS89 datum and is compatible with the WGS84 datum used by satellite navigation devices.

ROADS AND PATHS

Not necessarily rights of way



PUBLIC RIGHTS OF WAY

The representation on this map of any other road, track or path is no evidence of the existence of a right of way.

Public rights of way shown on this map have been taken from local authority definitive maps and later amendments.

The symbols show the defined route so far as the scale of mapping will allow. Rights of way are liable to change and may not be clearly defined on the ground. Please check with the relevant local authority for the latest information.

Rights of way are not shown on maps of Scotland, where rights of responsible access apply. For more details visit: outdooraccess-scotland.com

OTHER PUBLIC ACCESS

◆ ◆ National Scotlar Europe

National Trail, Scotland's Great Trails, European Long Distance Path and selected recreational routes

National Cycle Network;

0 0 0

On-road cycle route



Traffic-free cycle route



Cycle route number; National / Regional



Other route with public access (not normally shown in urban areas)

The exact nature of the rights on these routes and the existence of any restrictions may be checked with the local highway authority. Alignments are based on the best information available. These routes are not shown on maps of Scotland.

Danger Area Firing and Test Ranges in the area. Danger!
Observe warning notices.

RAILWAYS

Track multiple or single Track under construction Light rail system, narrow gauge or tramway

Bridges, footbridge Tunnel, cutting

Station, (a) principal

Siding

Light rail system station

Viaduct, embankment

Level crossing

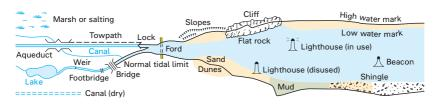
General Information



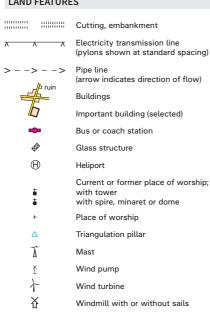
National County, Unitary Authority, Metropolitan District or London Borough National Park District

WATER FEATURES

Contour values in lakes are in metres



LAND FFATURES



Graticule intersection at 5' intervals

(only shown on our printed maps)



Landfill site or slag/spoil heap



Coniferous wood



Non-coniferous wood



Mixed wood



Orchard



Park or ornamental ground



Solar farm



Access land (symbols indicate owner or agency - see below)



Forestry and Land Scotland



Natural Resources Wales

Forestry England



National Trust; always open, limited access - observe local signs



National Trust for Scotland;



always open, limited access observe local signs



Forestry Division Plantation (Isle of Man)



Manx National Heritage

ABBREVIATIONS			See our website for full list
Br	Bridge	MS	Milestone
Cemy	Cemetery	Mus	Museum
CG	Cattle grid	Р	Post office
СН	Clubhouse	PC	Public convenience (in rural areas)
Coll	College	PH	Public house
Fm	Farm	Sta	Station
Но	House	Sch	School
Hospl	Hospital	TH	Town Hall, Guildhall or equivalent
MP	Milepost	Univ	University

ARCHAEOLOGICAL AND HISTORICAL INFORMATION

Site of antiquity Roman Site of battle VILLA (with date) ★ "" Visible earthwork Non-Roman Castle

Information sourced from Historic England, Historic Environment Scotland and the Royal Commission on the Ancient and Historical Monuments of Wales.

HEIGHTS



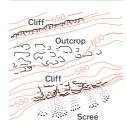
Contours are at 10 metres vertical interval

· 144

Heights are to the nearest metre above mean sea level

Where two heights are shown, the first is the height of the natural ground in the location of the triangulation pillar, and the second (in brackets) to a separate point which is the natural summit.

ROCK FEATURES



1 metre = 3.2808 feet 1000 -- 3000 900 -800 -_ __ 2500 - 2000 600 -500 ---- 1500 400 -- 1000 300 -200 - 500

CONVERSION METRES - FEET

15.24 metres = 50 feet

100 -

Metres 0 =

Tourist Information

Viewpoint 180°



Viewpoint 360°





Visitor centre



Walks / trails





Nature reserve



Picnic site



Youth hostel



Golf course or links



Garden / arboretum





Camp site / Caravan site



Camping and caravan site





Selected places of tourist interest



Information centre, all year / seasonal



Parking



Park & Ride, all year / seasonal



Phone, public / emergency



Recreation / leisure / sports centre



World Heritage site or area