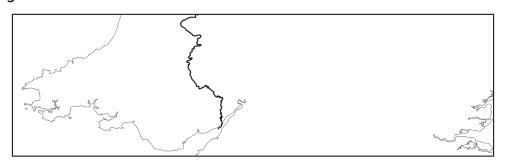


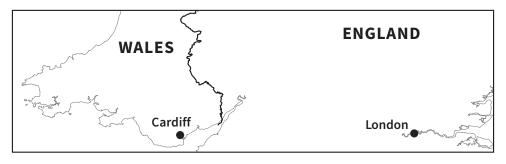
OUTLINE MAP of the UNITED KINGDOM

COUNTRY and EUROPEAN REGION BOUNDARIES April 2016

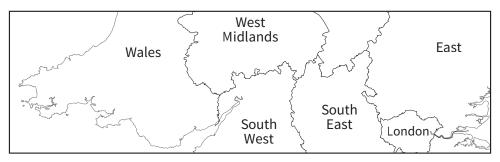
Page 2 – UK countries without names



Page 3 - UK countries with names and capital cities



Page 4 - UK European Regions



Printing You can print these maps at A4 or bigger; just choose the option you want when you go to print.

Map layers Choose how much detail you see by toggling the different layers of each map on and off – to do this you'll need PDF software that supports this feature.





